Pine Creek Frontage, 187 Acres, 3 bed 2.5 Baths, Tastefully Updated, Working Pens 1358 Bradford Road Willow Springs, MO 65793

\$1,496,000 187± Acres Texas County









### **SUMMARY**

#### **Address**

1358 Bradford Road

#### City, State Zip

Willow Springs, MO 65793

#### County

**Texas County** 

#### **Type**

Hunting Land, Farms, Residential Property, Recreational Land, Ranches, Single Family, Horse Property, Riverfront

#### Latitude / Longitude

37.0813324 / -91.8365335

#### Taxes (Annually)

852

#### **Dwelling Square Feet**

2240

#### **Bedrooms / Bathrooms**

3 / 2.5

#### **Acreage**

187

#### **Price**

\$1,496,000

#### **Property Website**

https://mossyoakproperties.com/property/pinecreek-frontage-187-acres-3-bed-2-5-bathstastefully-updated-working-pens-texasmissouri/29230/









### **PROPERTY DESCRIPTION**

Private, Peace & Serenity- Almost everything you would want is on this Beautiful Missouri Working Farm! situated on Pine Creek and close to Jacks Forks River. The Ranch style home offers 3-bedroom, 2.5 bath with fully finished walkout basement. Home was updated in 2021, dry wall, flooring, kitchen cabinets & countertop's, walk-in solid surface shower, custom metal handrail, septic pump station. Newer metal roof, pressure tank, central heat and air, wood stove. Walkout basement would make a great mother-in-law quarter. Beautiful deck overlooking Pine Creek. The home is situated at the end of a 3/4 mile driveway and sets on a bluff overlooking Pine Creek. Relax on the deck after a long day, surrounded by trees, listening to the creek peacefully run by. On hot days enjoy a dip in your own private swimming hole and cave. The 187 acres contains roughly 100 acres of fenced pasture land divided into 10 individual pastures for rotational grazing, working pens, 6 automatic waterers, 5 hydrants, 1 tank, 3 ponds, 85% new fence. Two drilled wells, some marketable timber, hay barn, 'pole barn with stalls, chicken coop. Pine Creek feeds into Jacks fork river less than 100 yards from the property. This is a truly unique opportunity that you do not want to miss out on.Call Linda 417-274-0142










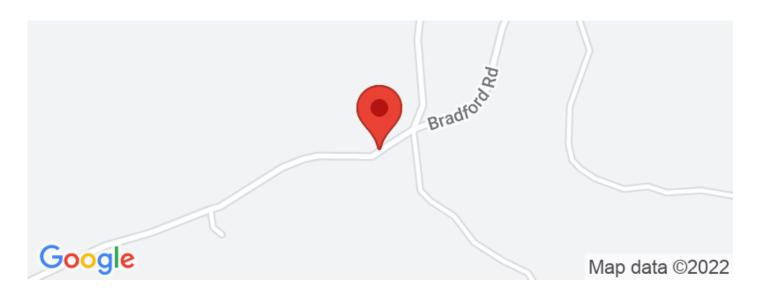


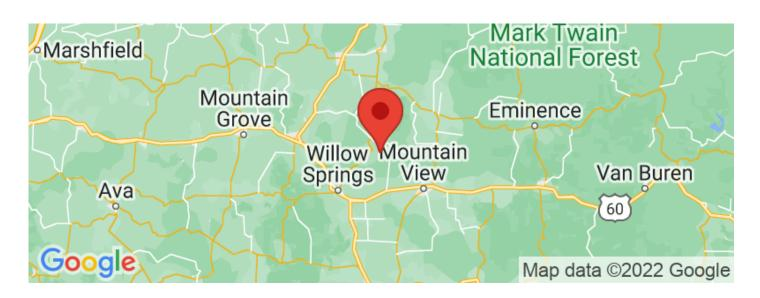






## **Locator Maps**







## **Aerial Maps**







### LISTING REPRESENTATIVE

For more information contact:



Representative

Linda Francis

Mobile

(417) 274-0142

**Email** 

Ifrancis@mossyoakproperties.com

**Address** 

412 W US 60 Ste E

City / State / Zip

Mountain View, MO 65548

<u>NOTES</u>			



<u>NOTES</u>		



### **DISCLAIMERS**

Information in this brochure is provided solely for information purposes and does not constitute an offer to sell or advertise real estate outside the states in which broker or agent licensed. The information presented has been obtained from sources deemed to be reliable, but is not guaranteed or warranted by the agent, broker, or the sellers of these properties. This offering is subject to errors, omissions, prior sale, price change, correction or withdrawal from the market without notice. All references to age, square footage, income, expenses, acreage, carrying capacity, and land classification, etc. are approximate. Prospective buyers are chargeable with and expected to conduct their own independent investigation of the information and the property and to rely only on those results. Sellers reserve the right to accept or reject any and all offers without liability to any buyer or cooperating broker.

Maps are provided for illustration purposes only, the accuracy is not warranted. Parcels on interactive maps are not adjusted to match aerial backgrounds. This information is for reference purposes only and is not a legal document. Data maps contain errors. The seller and seller's agent are making known to all potential buyers that there may be variations between the location of the existing fence lines and the legal description of the deeded property. Seller and seller's agent make no warranties with regard to the location of the fence lines in relationship to the deeded property lines, nor does the Seller make any warranties or representations with regard to the specific acreage contained within the fenced property lines. Seller is selling the property in an "as is" condition, which includes the location of the fences as they exist. Boundaries shown on the accompanying maps are approximate, based on county parcel data. The maps are not to scale. The accuracy of the maps is not guaranteed. Prospective buyers are encouraged to verify fence lines, deeded property lines and acreages using a licensed surveyor at their own expense.



**MORE INFO ONLINE:** 

Mossy Oak Properties Mozark Realty 947 N. Westwood Blvd. Poplar Bluff, MO 63901 (573) 712-2252 MossyOakProperties.com

