Country Home and Land in Wayne County, MO 76 Wayne 312a Patterson, MO 63956 \$239,000 0.510± Acres Wayne County









#### **SUMMARY**

**Address** 

76 Wayne 312a

City, State Zip

Patterson, MO 63956

County

Wayne County

Турє

Residential Property, Recreational Land, Farms

Latitude / Longitude

37.1885 / -90.55096

**Dwelling Square Feet** 

1500

**Bedrooms / Bathrooms** 

3/2

**Acreage** 

0.510

**Price** 

\$239,000

#### **Property Website**

https://www.mossyoakproperties.com/property/country-home-and-land-in-wayne-county-mo-wayne-missouri/42062/









#### **PROPERTY DESCRIPTION**

Country home and land for sale in Wayne County, Missouri. Located near Sam A Baker State Park near Patterson, this 3 bedroom 2 bath home is situated on 12+/- fenced acres and is an excellent candidate for livestock. This all electric home features CHA, cathedral living rocceiling and attached garage. No restrictions of record. Located just a short distance from Clearwater Lake, State Parks and Scenic Riverwater out to the country and start enjoying The Ozarks!









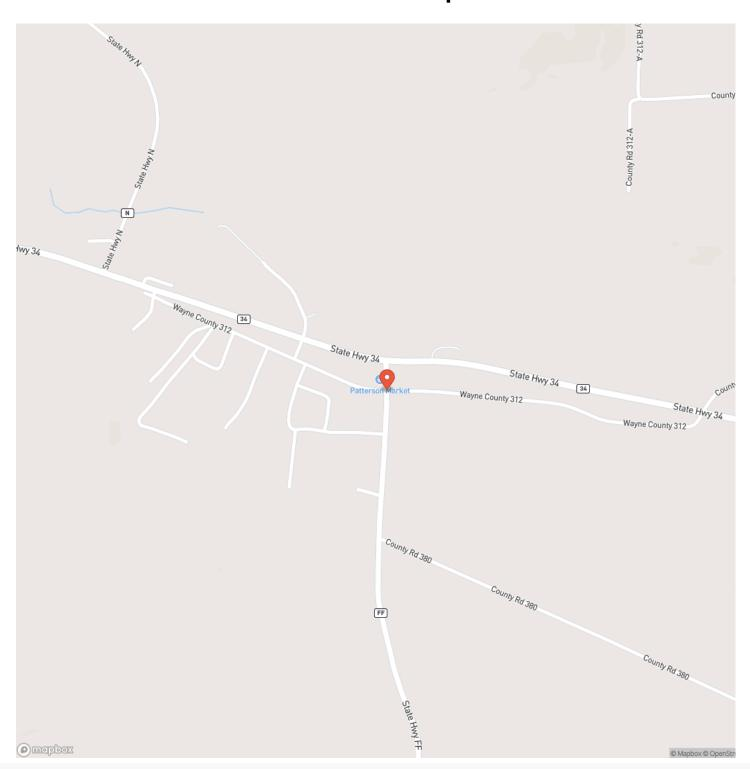






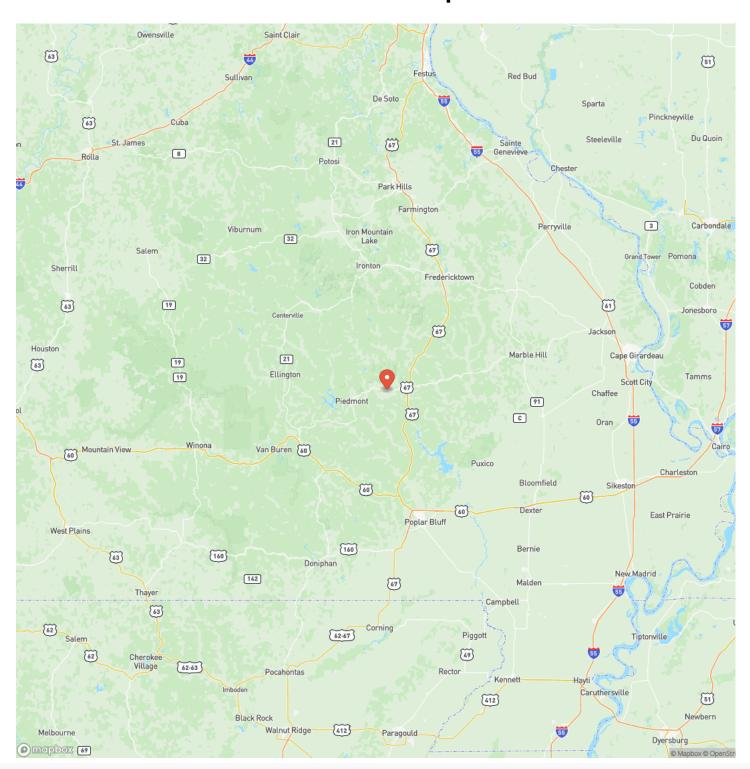


#### **Locator Map**






#### **Locator Map**





### **Satellite Map**





### LISTING REPRESENTATIVE For more information contact:



Representative

Lucas Edington

Mobile

(573) 718-2800

Office

(573) 712-2252

Email

ledington@mossyoakproperties.com

**Address** 

947 N. Westwood Blvd.

City / State / Zip

Poplar Bluff, MO 63901

<u>NOTES</u>			



<u>NOTES</u>	
	_



#### **DISCLAIMERS**

Information in this brochure is provided solely for information purposes and does not constitute an offer to sell or advertise real estate outside the states in which broker or agent licensed. The information presented has been obtained from sources deemed to be reliable, is not guaranteed or warranted by the agent, broker, or the sellers of these properties. This offering is subject to errors, omissions, prior sale, price change, correction or withdrawal from the market without notice. All references to age, square footage, income, expenses, acreage, carrying capacity, and land classification, etc. are approximate. Prospective buyers are chargeable with and expected to conduct their own independent investigation of the information and the property and to rely only on those results. Sellers reserve the right to acc or reject any and all offers without liability to any buyer or cooperating broker.

Maps are provided for illustration purposes only, the accuracy is not warranted. Parcels on interactive maps are not adjusted to match at backgrounds. This information is for reference purposes only and is not a legal document. Data maps contain errors. The seller and selle agent are making known to all potential buyers that there may be variations between the location of the existing fence lines and the legal description of the deeded property. Seller and seller's agent make no warranties with regard to the location of the fence lines in relations to the deeded property lines, nor does the Seller make any warranties or representations with regard to the specific acreage contained within the fenced property lines. Seller is selling the property in an "as is" condition, which includes the location of the fences as they exis Boundaries shown on the accompanying maps are approximate, based on county parcel data. The maps are not to scale. The accuracy of the maps is not guaranteed. Prospective buyers are encouraged to verify fence lines, deeded property lines and acreages using a license surveyor at their own expense.



Mossy Oak Properties Mozark Realty 947 N. Westwood Blvd. Poplar Bluff, MO 63901 (573) 712-2252 MossyOakProperties.com

